Amelia Island Trails (AIT) Progress and Proposed 5-YR Plan

JANUARY 16, 2018

PHIL SCANLAN FRIENDS OF AIT, INC. – CEO

WHY AM I HERE?

1. We have made good progress on A.I. Trails.

2. We CAN'T meet our Goal without your support

3. We need your help; NOW.

AIT www.AmeliaIslandTrail.org

NFL Bike www.AmeliaIslandCycling.com

TDC www.AmeliaIsland.com

ECG www.greenway.org

GA Trails www.coastalgeorgiagreenway.org

Timucuan www.timucuanparks.org

Amelia Island Trails- Overview

- **OWhy** Trails are needed
- **OHOW** Trails are funded
- **OWhat** Trails have been constructed and funded
- What Trail improvements are needed
- Funding proposal for safe connections to downtown Fernandina Beach



Alternative Transportation Modes

Bike Lanes and Multi-use paths are best

- Multi-use path and bike lanes availability would enable resident connections to about 50% of Amelia Island in 30 minutes
- Sidewalk availability would only enable connection to about 10%
- Multi-use paths (10 foot wide paved) cost about the same as 5 foot cement sidewalk (Construction and Maintenance)
- □ Therefore, best alternative mode is multi-use paths and bike lanes, by a factor of 5 over sidewalks
- □ Fed. & State Multi-use path grants (large \$\$) require a clear ROW. Grants fund design, materials and construction
- □ City or County must accept maintenance responsibility for multi-use paths; est. is about \$2,000/mile/yr.

Comprehensive Plans Support bicycling



□ F.B. Goal 2- Multi-Mode Trans

- Ensure <u>multi-use pathway</u> network
- Promote <u>multi-use pathways</u>
- Support efforts towards completing trail opportunities

☐ F.B. Goal 6- Recreation

Emphasize pedestrian and bicycle access to parks

■ Nassau County Trans. Element

Promote <u>alternative modes</u> of Transportation & link parks

Fernandina Beach 2017 Survey

Residents support bicycling path improvements

1. Resident Satisfaction	Good Or Excellent
Quality of Life	91%
Ease of Walking	79%
Path & Walking Trails	74%
Travel by bicycle	63%
2. Resident Usage	At Least once a Month
Walked or biked instead of drive	74%
3. Resident Priority	
Importance of maintaining and expanding sidewalks and <u>bicycle paths (#1 Priority)</u>	76%

Amelia Island Trails Goal is to become the best in Florida

Goal- To help Amelia Island become the best place in Florida to walk, run and bicycle safely.



Strategies

• Recreation

Provide safe paths for people to run, walk and bicycle to and from the Parks

OTransportation

Provide safe paths for transportation to jobs, stores, events, dining and schools

Amelia Island Trail Trails provide "A Path to Parks"

Amelia Island Parks

- Downtown Marina Park
- > Central Park
- > Pirates Playground
- > Main Beach
- > Egans Creek
- > Seaside
- > Ybor Alverez ball field
- > Crane Island Park
- > Peter's Point
- > Burney
- > Fort Clinch
- > Amelia Island State Park
- > Timucuan at American Beach

□South of Amelia Island

- **▶**Big Talbot
- **►** Little Talbot
- >Timucuan NPS

□**North of Amelia Island**

- **≻Cumberland Island NPS**
- **▶**Crooked River

Black is National or State Park – with Trails inside.

Helping People Get to Work

The community supports - Adult Bikes for Barnabas (ABB)

OAIT/UU Team solicits funding

- Used adult bikes and funds for parts refurbishment
- **Fernandina Beach Cycling (On 8th St.)**
 - Repairs used bikes "<u>labor free</u>" and maintains inventory
- Barnabas qualifies applicants
 - → "All" in need are provided an adult bike
- ABB has provided 296 bikes

In 7 years: 2011 through 2017



East Coast Greenway (ECG) ECG is the *Key to Multi-Use Path Grants*

<u>oECG Goal is to Connect:</u>

- → 3,000 mile spine route with multi-use paved path.
 - → 1,000 miles of spur loops
 - + 15 US States- Maine to Florida
 - **→ 450 towns**
 - **→ 13 Florida coastal counties**
- Federal DOT Trail <u>Grant</u>priority #1 -- is ECG Trail
- OAmelia Island needs ECG connections from Peter's Point to downtown FB & GA.
- ECG National Trail is 30% complete as of 2017



Amelia Island Trail Construction Completed in 2009- 2017

85% of new A.I. trails are <u>Multi-Use Paths and Bike Lanes</u>

1	Description	Miles			
1	Sidewalks- 14 th street	2.0			
2	Bike-Lanes- AIA bike-lanes along shore	10.5			
3	Boardwalk- Access Egans Creek Greenway trail	N/A			
4	Sidewalks- Safe routes to school for Emma Love	0.2			
<i>5</i>	Multi-use paved path- Jasmine off-road	1.5			
6	Multi-use paved path- AIT North-South	6.0			
7	Multi-use paved path- A.I. Pky/Julia A.B. center	0.2			
8	Sidewalks - Safe routes to school to Southside	1.0			
9	Crosswalk- AIA access to Big Talbot Park trails	<u>N/A</u>			
\$4M	Funding: 84M over 8 years, about \$500,000/year 21.4 Miles 83M (75%) in Federal and State grants				

Amelia Island Existing Trails by Surface type However, only 40% of total is <u>Bike Paths & Bike Lanes</u>

	Surface Type	Miles
1	Paved paths	7.0
2	Bike Lanes	13.8
3	Sidewalks	20.5
4	Dirt Paths	5.3
5	On-Road	3.4
6	Water-Taxi	0.0
7	Bridge Connection	<u>1.0</u>
	TOTAL A.I. TRAILS	51 miles

Amelia Island Trails 5-yr Plan Proposal

Five Year proposal includes a multi-use path increase of 270%

TRAIL Multi-Use Paths	MILES	Funding Source/ Co	nstr. Date	FUNDS
River to Sea - <u>Path</u>	2.6	Fed. TPO/Developer	r 2018	\$1.8M
AIA Parkway - <u>Path</u>	3.0	Fed. TPO	2021- 22	\$2.5M
Citrona Ave - segment	0.2	State -TPO	2021	\$0.2 M
F.B. Trail & Loop <u>Paths +</u>	<u>6.6</u> 12.4	State –FDOT Sun Ti (Rank # 2)	rails	\$ <u>5.0M?</u> \$9.5 M
TRAIL –Water & On-Roads	MILES			Status
Sawpit Island <u>-Path</u>	1.0	TBD (Timucuan Tro	uils Plan)	TBD
FL-GA Water Taxi	8.0	TBD (50% GA & 50%	% FL)	TBD
Safe roads to FB	5.5	City of FB, Nassau (County	<u>TBD</u>
	14.5			

STATE SUN-TRAIL GRANT of \$5 M ?? Specific trail definition needed. Sun-Grant "priority rank" improvement needed

13

TWO PROPOSED TRAILS FOR SUN GRANT

F.B. Trail - (ECG SPINE ROUTE - F.B. TO PETERS POINT.)

- 1. Front St. PATH
- 2. Citrona PATH
- 3. Ocklawaha PATH
- 4. + ON-ROAD SEGMENTS

F.B.-Old Town-Ft. Clinch-Loop


- 1. N. 14th St. PATH
- 2. Ft. Clinch On-Road segments
- 3. Atlantic Bike-Lanes

Amelia Island Trails FL-GA connection FL-GA Water Taxi incentive funding needed

Private Water-Taxi:

Daily service proposal for this ECG spine segment.

Incentive for 1 st two years	Status
Waiver dock fees	Committed
Web site schedule support	Committed
Starting Capital \$40,000	TBD



Trail Funding Process Federal & State have "Trail budgets & 5-year plans" **FEDERAL FUNDING STATE FUNDING U.S. Congress FL Legislature ECG FL Trails Foundation** U.S. DOT FL DOT State/Region F.B Nassau AIT **FL DEP TPOs** City **County Greenway &** Trails **ECG AIT Counties & Cities** [E-mail address]

Amelia Island Trails Budget Proposed County and City Annual Budgets

Nassau	
	COUNTY

Transportation Budget

\$ 5,000,000

10% for Nassau Trails

\$ 500,000

60% for Amelia Trails (2 Districts)

\$300,000

City of Fernandina Beach

Transportation Budget

\$ 500,000

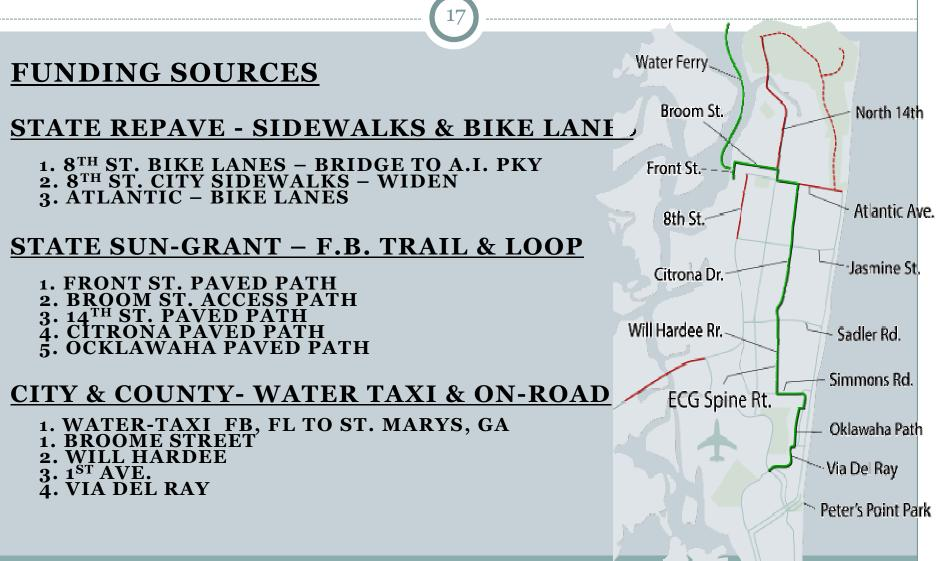
10% for F.B. Trails

\$50,000

Total Amelia Island Trails Budget \$
for improvements and maintenance

\$ 350,000

Amelia Trails – 5 Year Plan Map Proposal for Safe Paths to Downtown Fernandina Beach



Amelia Island 5-Year Trail Project Plan (\$ M)

85% funding by Fed. & State Grants is possible

				10				
Trail Project	t / Funder	2018	2019	2020	2021	2022	Total \$	Total %
8th street St	tate & C & C	0.6					0.6	
River to Sea F	ed. & Dev.	1.8					1.8	
Front Street C	C & C		0.3	0.2			0.5	
Water Taxi C	C & C	0.02					0.02	
Broom Street (C & C			0.1	0.3		0.4	
Atlantic Ave. S	State				0.2		0.2	
1 st . Ave C	: & C					0.1	0.1	
A.I. Parkway F	ed.			0.7	1.2	1.3	3.2	
N. 14 th St. St	tate - SUN				2.0		2.0	
Ocklawaha S	State - SUN					1.2	1.2	
Citrona Dr.	State - SUN				0.2	1.0	1.2	
Will Hardee	C & C					0.1	0.1	
Via Del Ray	C & C					0.1	0.1	
Funding Sour	ces							
Federal		2.2			1.2	1.3	4.7	41%
State		0.4			2.4	2.2	5.0	44%
County / Cit	ty (C & C)	0.2	0.3	0.3	0.3	0.3	1.4	12%
Private Develope	er	0.3					0.3	3%
TOTAL		3.1	0.3	0.3	3.9	3.7	11.4	100%

We can improve Bike Safety connections with Construction in 2018


Key Island Connections possible: \$3,374,000 (1.5% city)

Connection	Surface Type	Location	<u>Funding</u>
1. East-West across island	Multi-Use Path	Crane Island to Ocean – Bailey & Simmons Rd.	Federal Grant by TPO & Developer \$1.8 M
2. South & West River Bridges	Buffered bike- lanes	Amelia and Nassau River vehicle bridges	State FDOT \$54K
3. South Fishing Bridge – Saw Pit Island road	Multi-Use Path – Pedestrian Bridge	Nassau River pedestrian bridge crossing	Fed. & State – Timucuan Plan funds \$1.0 M
4. North across St. Mary's River	Daily Water Taxi AM & PM trips	FB Marina to St. Marys Marina	City and County Each state \$20K
5. Safer 8 th St. path to FB	Bike Lanes bridge Widen city sidewalks	A1A (8 th St.)	State repaving \$0.5 M

Amelia Island & Timucuan Trails THEY GO GREAT TOGETHER

20











AIT & Timucuan Multi-Use Trails Comparison

A complete "Cumberland to Timucuan" plan is needed

	AIT Miles	PLAN \$ M	\$/mile	TIMUCUAN Miles	PLAN \$ M	\$/mile
CONSTRUCTED	7.0	\$2.6	\$0.4	5.5	??	??
FUTURE FUNDED	12.4	\$9.5 (\$5 M rank 2)	\$0.8	5.0	\$25.8	\$5.2*
ECG SPINE GAPS NOT FUNDED						
GA-FL W.Taxi	8.0	\$0.02	\$0.002			
Saw Pit Bridge				0.3	\$1.0	\$3.3
* Huguenot Park to	Fort	George	River	Spur: Rank 1	\$8.7	\$34.8

Amelia Island Trails

Action is needed "now" by City & County Commissions

Why Now?

- 1. Widening of sidewalks and adding bike lanes on 8th St. needs commission approval to get state funding (2018 const.)
- 2. F.B. Trail (ECG Spine Route) needs commission approval --to get ECG approval -to get Fed. or State grant approval & priority
- 3. Water-Taxi (ECG Spine Route) cannot be implemented w/o a funded plan
- 4. A funded plan is needed to implement Comprehensive Plan goals and F.B. Citizen priorities
- 5. Continued improvements toward AIT Goal of being Best is not possible without a funded City and County joint total island Trail Plan
- 6. Without a Commission A.I. Trail funded plan; the ECG may withdraw support for further A.I. trail improvements
- 7. A Commission approved A.I. Trail plan could triple past annual trail grants

Amelia Island Trails

Commissions actions required

Approve a Resolution to:

- 1. Create an A.I. annual Trails Budget
- 2. Adopt the proposed 5-Year A.I. Trail Plan (2018-2022)
- 3. Assign the annual Trail budget to Trail Planner Manager
- 4. Establish an A.I. Trail Team of 3 to update the 5-year plan annually: City & County Trail Planners & AIT-CEO
- 5. Require an annual (Jan.) A.I. Trail Progress 5-year plan update from A.I. Trail Team for Commission approval
- 6. Request FDOT bike lanes additions & sidewalk widening for 8th St. in 2018
- 6. Request SUN Trail A.I. Grant ranking be reevaluated in June 2018; based on Commission approval of AIT 5-year plan
- 7. Request A.I. Trail Team to develop joint plans with Timucuan Trails and GA Trails for safe connections South & North